

2022/23

Western Football League

coatstu4 [Company n

2022/23

This League is part of levels 9 to 10 or 5 to 6 on the FA Non-League Pyramid, Step 5 of the National League or Level 9 on the Pyramid League System to the Southern League Division One Central or South West.

Step 6 of the National League or Level 9 on the Pyramid League System are promoted to level five within their leagues or with leagues outside that are affiliated to the league

The symbols are:



= Local Bus



= Car



= Railroad



= Walking distance and time to do it in

- Western League Premier Division (Level 9)
- 23 Western League Division One (Level 10)

Premier Division

This is Step 5 League leading to the Evo Stick Southern League Division One South & West

Ashton & Backwell United

Ground - Backwell Recreation Ground, West Town Road, Backwell BS48 3HQ

Telephone - 07916 120 382 Founded: 1911 (Backwell United) Capacity: 1,200 (120 Seated) Team Nickname: The Stags



Driving to the Ground



From the south take junction 21 on the M5 and at the roundabout take the third exit on to the A370 with the entrance to the ground is on the left approximately 500 metres past the New Inn Pub and Restaurant.



From the North take the M5 to junction 19 and take the first exit at the roundabout and then first right into High Street and follow the road left into Mill Lane and at the end of the road at the t junction turn right into Clevedon Road, then second into Waxhall Hill and at the bottom of the road at the T Junction turn right into Bristol Road and then take the second exit at the mini roundabout.

Travel down the High Street and take second right after the Sawyers Pub into Nailsea Park and at the crossroads and turn right the entrance is on the right, approximately 500 metres.

Public Transport





12 minutes

Train to **Nailsea and Backwell Railway Station** walk out on to Station Road turn left walk straight on to Backwell Crossroads and turn right the entrance is on the right, approximately 500 metres.

Admission

Adults £6 OAP's/Students £3

Barnstaple Town

Ground - Mill Road Barnstaple EX31 1JQ

Telephone (01271) 343469

Founded: 1886

Capacity: 5,000 (250 Seated)
Team Nickname: Barum



Driving to the Ground



Take the M5 to Junction 27 and then and at the roundabout at the top of the slip road take the third exit onto the A361 then go straight on at the next two roundabouts then at the third at the Premier Inn in Barnstaple take the second exit onto eastern Avenue and go straight on at the next two roundabouts.



At the Esso roundabout take the second exit onto Belle Meadow road and at the next roundabout take the first exit onto Piton Parkway and go through one roundabout onto Alexandra Road and at the next roundabout take the first exit onto Pilton and third exit onto Rolle Street at the next roundabout and then second left into Mill Road and the ground is at the bottom on the right.

Public Transport





18 minutes

Train to **Barnstaple Railway Station** then walk up to the top of Station Road to the mini roundabout turn right and cross the bridge up Brompton Road to Youngs Toy Store turn left into High Street and at the roundabout walk straight on into Rolle Way then second left into Mill Road, with the ground is located 200 yards on the right

Admission

Adults £6 OAP's/Students £3 Under 16's £2

Programme

£2.00

Bitton

Ground - WDS Associates Legal Services Stadium, Bath Road Bitton BS30 6HX

Telephone (0117) 9323222

Founded: 1890

Capacity: 2,000 (100 Seated)

Team Nickname: Ton

Driving to the Ground



North

Take the M5 to Junction and the take the M4 to Junction 18, then take the third exit at the roundabout and take A46 towards Bath, at the first roundabout take the third exit onto the A420 for Wick/Bridgeyate. On approach to Bridgeyate first exit at mini-roundabout onto A4175 and straight on at the next roundabout follow for 2.2 miles, then take the first exit at the mini roundabout for Bath on A431 with the ground is 100 yards on the right.



South

Take the A37 to White Cross Garage Hallastrow and take a right at the crossroads the A39 for Bath and at the Toll Gate lights take a left and at the next roundabout take the first exit and straight on at the next roundabout and at the fox and hounds roundabout take the second exit Avon Mill Lane and first exit at eh next roundabout and at the T junction take a right into Keysham Road and at the mini roundabout take the second exit onto Bath Road (A431) at the mini roundabout go straight on with the ground is 100 yards on the right.



Public Transport









Train to Lawrence Hill Railway Station then walk out then take a right and walk down to the bus stop First Bus in Bristol, Citylines East 45 Bus to Cherry Garden Road just before the mini roundabout then go straight on with the ground is 100 yards on the right.



Admission

Adults £5 OAP's/Students £3 Under 16's £2

Bridgwater Town

Ground: Fairfax Park, College Way, Bridgwater, Somerset TA6 4TZ

Main Telephone: 01278 446899

Founded: 1898

Capacity: 2,500 (210 Seated)
Team Nickname: The Robins

Driving to the Ground



Take the M5 to Junction 23 take the A39 exit to for Bridgwater and Wells then at the roundabout take the first exit onto A39 then take the first right into Bath Road with the ground between Bridgwater College and Rugby Ground by railway bridge on the left-hand side.



Public Transport & Walking





10 minutes

Train to Bridgewater Rail Station is 10 minutes from the ground by coming out of the main booking hall and walking up Wellington Street till the roundabout then take the first right and walk down Bath Road past the Rifles Pub and after the bridge take the first right down College Way the ground is the first lane on the right after the bend the ground is in front of you.



America Pink (Wycombe Wanderer)

Admission

Adults £10 OAP's/Students £8 Under 16's £2

Programme

£2.00

Buckland Athletic

Ground - Homers Heath, Kingskerswell Road, Newton Abbot, TQ12 5JU

Telephone: 01626 361020

Founded: 1977 Capacity: 2,000

Team Nickname: Bucks



Driving to the Ground



Take the A380 signposted Torquay and travel along this road until you reach Penn Inn roundabout. From the north take the third exit at the roundabout and first exit from the south, towards the town centre. Filter left at the first set of traffic lights and take a left into Keyberry Road go pass Sainsbury's, and you are now on the main road towards Decoy, go under the railway bridge and follow this road to the next mini-roundabout, go straight across into Kingskerswell Road passing the Keyberry Hotel on the left with the ground is situated on the right-hand side after 500 yards.

Public Transport





24 mins

Train to **Newton Abbot Railway Station** then from the main entrance turn left and at the end of the road take a left into Torquay Road then first left into Keystone Road past the church to the mini roundabout then go straight on into Kingskerswell Road and the ground is on the left just past Sunlight works

Admission

Adults £6

Cadbury Heath

Ground - Springfield, Cadbury Heath Road Bristol BS30 8BX

Telephone: 07971 399268

Founded: 1894

Capacity: 1,500 (100 Seated)
Team Nickname: Heathens

Driving to the Ground



Take the M5 from the north and south join the M4 at junction 16 and then join the M32 Exit 1 and take the first exit at the roundabout follow signs for ring road and go straight on at the next six roundabouts following the A4173, at the seventh take the first exit at the roundabout for Cadbury Heath, take the first right into Tower Road North, turn right into Cadbury Heath Road and the entrance to the ground is 100 yards on the right marked with a footpath sign.



Public Transport





minutes \rightarrow



42 →



2 minutes

Train to Lawrence Hill Railway Station walk four minutes to the Bus Stop A and take the First Bus Citylines East 42 Bus to Cadbury Heath walk 150 Yards turn left into Cadbury Heath Road, ground 50 yards on right via Cadbury Heath Social Club car park.

Admission

Adults £6 OAP's/Students £4

Clevedon Town

Ground: The Hand Stadium, Davis Lane, Clevedon, BS21 6TG

Main Telephone No: 01275 871600 Founded: 1880 (Clevedon FC) Capacity: 4,000 (1,900 Seated) Team Nickname: Downie

Driving to the Ground



Exit Junction 20 from the M5 then at the bottom of slip road third exit from the north first from the South then at the next roundabout take the first exit at the roundabout into Central Way. At next roundabout turn left into Kenn Road then cross over the river bridge, then take first left into Davis Lane, over motorway, with the Hand Stadium is 200 yards on the right (second right after the bridge) and up the lane with parking behind the main stand



Public Transport & Walking











8 minutes

Trains to **Yatton Railway Station** then outside the rail station take **HCT Group 6 Bus** to Colehouse Lane then first right into Davis Lane then second right after crossing the M5 again and the ground is at the top of the lane on the right.

Admission

Adults £6 OAP's/Students £3 Under 16's £1 £2.00

Falmouth Town

Ground - Bickland Park, Bickland Hill Falmouth TR11 4PB

Telephone: 01326 375156

Founded: 1949

Capacity: 6,000 (300 Seated) **Team Nickname:** ambers

Driving to the Ground



Take the A30 to Carland Cross and then take the first exit left onto the A39 and keep on the A39 to Hillend Roundabout and take the second exit into Union Road and go straight on at the roundabout the ground is 150 yards on the left.



Public Transport





10 minutes

Train to **Penmere (Cornwall) Railway Station** come out of the main entrance then turn right and then first right into Shelburne Road and at the end of the road turn left and the ground is 20 yards on the left

Admission

Adults £5

Helston Athletic

Ground: Kellaway Park, Clodgey Lane, Helston. TR13 8PJ

Telephone: 01326 573742

Founded: 1896

Capacity: 2,000 (102 Seated)
Team Nickname: Blues



Driving to the Ground



Take the A30 to Cambourne and at the end of the slip road take a right thane first exit at the roundabout and straight on at the next at the Aldi roundabout take the second right and t the police roundabout take the second exit, join the B3303, then take a left at the T Junction joining the B3203 just past Lidel there is a double mini roundabout at the second take the first exit into Monument Road and follow the road right to the Texaco Petrol Station mini roundabout take the second exit and go straight on at the next roundabout and then first left and first left for the ground into Clodgey Lane.

Public Transport









8 minutes

Train to **Redruth Railway Station** and from outside the main entrance of the station and then take the **Transport for Cornwall 34 bus** and get off at Tesco and walk four minutes to the ground, go down the roundabout turn left and then first left and first left for the ground into Clodgey Lane



Admission

Adults £6 OAP's/Students £3

Ilfracombe Town

Ground: Marlborough Park, Marlborough Way, Ilfracombe. EX34 8AB

Telephone: 01271 865939

Founded: 1902

Capacity: 2,000 (50 Seated)
Team Nickname: Bluebirds



Driving to the Ground



Take the A39 to Blackmoor Gate and at the T Junction take a right onto the A399 to Knoll House and take a left for Ilfracombe and at the t Junction beside the Texaco Garage take a right onto the B3230 and at the white house take a left onto Old Barnstaple Road and you will see the floodlights on the right take a right and the ground and parking are at the top of Marlborough Way.

Public Transport







21 →

15 minutes

Take the train to **Barnstaple Railway Station** and walk over to Stop B and take the **Stagecoach 21 bus** to the Vicarage then walk back cross the road take a left into St Brannocks Road and at the T Junction take a left, then second left into Holme Park Road and at the T Junction take a right into Marlborough Road and the entrance to the ground is on the left just walk up to the end.

Admission

Adults £6 OAP's/Students £3

Keynsham Town

Ground - Crown Fields, Bristol Road, Keynsham BS31 2BE

Telephone - 01179 865878

Founded: 1895

Capacity: 2,000 (200 Seated)
Team Nickname: The K



Driving to the Ground



Take the M5 to Junction 19 and from the south its fifth exit and from the north its first exit at the roundabout, then at the next roundabout take the first exit onto the A370 and take the first exit for A4 Bath and merge back onto the A370 and at Bedminster roundabout and Temple roundabouts take the third exit and then follow it onto the A4, the Hicks roundabout take the third exit and the ground is at the bottom of Durley Hill On left immediately after 30 mph Speed Limit signs and footbridge with a small car park

Public Transport





8 minutes

Train to **Keynsham Railway Station** then go out to the main road take a left and go down Keynsham Road and walk down to the Church and at the mini roundabout take a right onto Bristol Road the ground is just past the Rugby club on the right.



Admission

Adults £6 OAP's/Students Under 16's £4

Millbrook

Ground - Jenkins Park, Mill Road, Millbrook, PL10 1EN

Telephone: 01752 822113

Founded: 1888

Capacity: 1,700 (112 Seated)
Team Nickname: The brook

Driving to the Ground

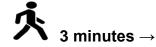


Take the A38 to the Trerulefoot roundabout and take the first exit onto the A374 and then after about four miles take a right for Millbrook and Crafthole B3247 and at the church mini roundabout in Crafthole take the first exit and then take the first left after DS Smith and take it to th St John's mini roundabout and go straight onto Southdown Road and the ground is on the right just after it becomes Mill Road with a small car park.



Public Transport









6 minutes

Train to **Plymouth Railway Station** then from outside the main entrance take the **Transport in Cornwall 70 bus** to Insworke Crescent walk back to the tennis courts, then take a left into Mill Lane the ground is on the right after around 100 yards.



Admission

Adults £5 OAP's/Students £3 Under 16's £2

Mousehole

Ground: Trungle Parc, Little Mousehole Lane, Paul, Penzance. TR19 6AZ

Telephone: 01736 731518

Founded: 1922

Capacity: 1,500 (120 Seated)
Team Nickname: Seagulls



Driving to the Ground



Take the A30 to Newlyn crossroads and then take a right for Newlyn and Mousehole and at the next crossroads take a right into Chywoome Hill and take a left for signposted Mousehole & Paul. Turn left and in half a mile before Paul Church turn right, at end of road is the ground adjacent to Paul Cricket Club.

Public Transport







5 minutes

Train to **Penzance Railway Station** then walk over to Stance C in the forecourt and take the **First Kernnow Lands' End Coaster bus** to Sheffield Garage on Long Row from there walk

a few yards and take a right the path will lead you to Paul Cricket club then walk across to the ground



Stephen Harris

Admission

Adults £5 OAP's/Students £3 Under 16's £2

Saltash United

Ground - Kimberley Stadium, Callington Road, Saltash PL12 6DX

Telephone: 01752 845746 Founded: 1890 (Essa FC) Capacity: 2,000 (200 Seated) Team Nickname: Ashes



Driving to the Ground



Take the M5 and then join the A38 Devon Expressway and take the first exit after crossing the Tamar Bridge, then take a left into Fore Street and at the roundabout take the third exit into Callington Road and ground is situated around 400 metres ahead on the left hand side adjacent to Leisure Centre and Police Station, take a left into Plougester Road and the club have a small car park on the right.



Public Transport





10 minutes

Train to **Saltash Rail Station** and then walk onto to Fore Street and walk 10 minutes straight up the road to the ground on the left. Trains are every two hours on a Saturday













6 minutes
to the end of the

The Alternative is taking the train to **Plymouth Railway Station** walk out to the end of the Station Lane cross the road and take the **Transport from Cornwall 72A bus** to the Leisure Centre walk back and take a right and the gates and social club are on the left.

Admission

Adults £6 OAP's/Students Under 16's £3

Shepton Mallet

Ground - Playing Fields, Old Wells Road, West Shepton, Shepton Mallet. BA4 5XN

Telephone - 01749 344609

Founded: 1986

Capacity: 2,000 (250 Seated)
Team Nickname: Mallet



Driving to the Ground



From the North take the A37 to the Charlton Inn and get into the right fork and turn right into Charlton Road and High Street crossroads with McColls on your right take a left and at the Cenotaph roundabout take the fourth exit.

From the south take the A37 to the Highwayman Inn roundabout and take the first exit and at the Cenotaph roundabout take the second exit.

From both directions leads into Townsend Street and at the Honda roundabout go straight onto go straight on at the next roundabout B3136 (Glastonbury Road) for approximately 800 yards, then turn right at the junction of Old Wells Road near King William Public House, with the ground 300 yards up the Old Wells Road, then turn left into the playing fields.

Public Transport





3 minutes →



 $74 \rightarrow$



11 minutes

Train to **Bath Railway Station** and walk over and take the **First Bus in Bristol, Bath and West 174 Bus** from the bus stop outside to outside the Cenotaph Townsend Street and at the Honda roundabout go straight onto go straight on at the next roundabout B3136

(Glastonbury Road) for approximately 800 yards, then turn right at the junction of Old Wells Road near King William Public House, with the ground 300 yards up the Old Wells Road, then turn left into the playing fields.



Admission

Adults £6 OAP's/Students, Under 16's £4

Sherborne Town

Ground - Raleigh Grove, The Terrace Playing Field, Sherborne, DT9 5NS

Telephone: 01935 816110

Founded: 1894

Capacity: 1,150 (200 Seated)
Team Nickname: Town



Driving to the Ground



From the North take the A37 to Rekelford roundabout in Yeovil and from the south take the A30 to Yeovil from the south go straight on and from the north take the first exit onto the A30 and as you come into Sherbourne take a right for Dorchester A352 over next traffic lights and at the next junction turn right, go over the bridge, then take second left marked 'Terrace Playing Fields' and turn into the car park, football club car park is situated in the far right-hand corner.



Public Transport





9 minutes

Train to **Sherborne Railway Station** then walk down the platform to the level crossing and take a right and walk to the end of New Road cross the road and take the path through the woods to the ground.

Admission

Adults £6 OAP's/Students, Under 16's £4

Street

Ground - The Tannery Field Middle Brooks, Street, BA16 0TA

Telephone: (01458) 445987

Founded: 1880

Capacity: 1,550 (150 Seated)
Team Nickname: Cobblers



Driving to the Ground



From the M5 take the A38 to Street and just before Clarks Westway take a right into Brooks Way and follow the road left and take the second left up the lane to the ground.

Public Transport





Train to **Taunton Railway Station** then take the **Busses in Somerset 1 bus** to the parade then walk over to the bus stop just past the roundabout and take the **Busses in Somerset 29 bus** to Hicks Cider Farm in Street. Walk back a few yards to the cross roads then turn right into Ivythorn Road and walk 200 yards then turn right into Green Lane then first left into Green Lane Avenue then second left down at the bend do a left right into Glanvill Road then take the lane up the back of the houses will lead you to a path to the ground.

Admission

Adults £7 OAP's/Students, Under 16's £4

Torpoint Athletic

Ground - The Mill Ground, Millhouse Close off Mill Lane, Torpoint PL11 2RE

Telephone – 01752 812889

Founded: 1887

Capacity: 2,500 (190 Seated)
Team Nickname: windmills



Driving to the Ground



Take the A38 to the Trerulefoot Roundabout take the first exit onto the A374 then take a right for St John and HMS Raleigh and then left for HMS Raleigh at the roundabout take the second exit at the Carbeile Inn onto, turn into Carbeile Road, then take right hand turning into Mill Lane, ground at bottom of lane.



Old Stand

Public Transport





3 minutes -





70



Train to **Plymouth Railway Station** then out of the main entrance up the approach and turn right and take the **Plymouth City 33 bus** to royal parade cross the road and from Stop A5 take the **Plymouth City 70 bus** to Carbeile School then take the first right into Carbeille Road and second right into Mill Lane and the ground is in front of you after 50 yards.

Admission

Adults £6 OAP's/Students Under 16's £4

Wellington

Ground - The Playing Field North Street Car Park off North Street Wellington TA21 8NE

Telephone – 01373 823409

Founded: 1896

Capacity: 1,500 (200 seated)
Team Nickname: Tangerines



Driving to the Ground



Leave the M5 motorway at Junction 26 and from the south take the first exit and from the north take the third exit and follow directions to Wellington, at the town centre traffic lights beside the Iron Duke Public house take a right into North Street, take the next left adjacent to the Fire Station and signposted 'Car Park', with the ground is in the corner of the car park.















22A —



8 minutes

Take the train to **Taunton Railway Station** then just outside the main entrance take the **Somerset Council 12 bus** to Castle Way then take the **Somerset Buses 22A bus** take it to the Police Station and Three Cups on Fore Street then walk a few yards and turn left into North Lane and walk through the car park to the ground on the left.

Admission

Adults £6 OAP's/Students Under 16's £3

Welton Rovers

Ground - West Clewes North Road, Midsomer, Bath BA3 2QD

Telephone – 01761 412097

Founded: 1880

Capacity: 2,400 (100 Seated) **Team Nickname:** Green Army

Driving to the Ground



Take the M5 to Junction and follow the slip road from North and south and at the roundabout take the second exit onto the Bristol Road and at the roundabout take the second exit onto the A38, then take a right at the New Inn pub in Cross and then join the A371 and take first

left after Draycott Primary School onto New Road and at the T Junction take a right into Plumber Lane and at the t Junction join the A39 by taking a left.

Keep on the A39 to Farrington Gurney take a right for Midsomer Norton A362 and at the Stones Cross pub roundabout take the third exit with the ground is on the right after around 100 yards.



Public Transport









174 →



8 minutes

Train to **Bath Spa Railway Station** then from Bath bus station take the **First Bus in Bristol, Bath and West 174 Bus** to the Hollies at the Midsomer Town Hall then walk back cross the road then take a right left into High Street then walk up to the Methodist Church then turn left into North Way and at the end turn right and the ground is across the road with the entrance 200 yards on the left.



Admission

Division One

Promotion to Western League Premier Division

AEK Boco

Ground: LA Clark Pavilion, Greenbank Road Hanham, Bristol. BS15 3RZ

Telephone: 01179 477331

Founded: 2003

Capacity: 1,500 (100 Seated)
Team Nickname: OCO

Driving to the Ground



Take the M5 junction 15 and join the M4 to Junction 19 and then join the M32 to Junction 1 and the roundabout take the first exit on the A4174 and at the next roundabout take the second exit and at the bottom Cleeve Hill and the crossroads take a right into Badminton Road and take the first exit at Kusto roundabout onto North Road and the light T Junction take a left, then take a right Kingswood Sports Club into Hanham Road, then straight on at the next roundabout.

The turn left into Court road at Avon Services garage at the T Junction take a right and first left and then first left at the Cross Keys pub into Greenbank Road the ground is around 300m on the right.













6 minutes

Train to **Keynsham Railway Station** the takefrom outside the station the **First Citylines 17 East bus** to the Blue Bowl walk back straight and cross into Highfield Avenue and the ground is straight in fronto you at the end of the road cross it and enter the Social club for a nice pint.

Admission

Adults £6 OAP's/Students Under 16's £4

Almondsbury

Ground - The Field, off Gloucester Road Almondsbury BS32 4AA

Telephone - 01454 612240

Founded: 1969 (Patchway North End FC)

Capacity: 1,500 (85 Seated)
Team Nickname: Almonds

Driving to the Ground



Take junction 15 on the M5 from the south take the first exit and from the north take the third exit on to the Gloucester Road, turn left at lights and ground is 150m on right hand side.

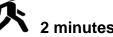












Train to **Bristol Parkway Railway Station** there walk out of the main entrance and then take a left and walk down 3 minutes to Stop B and take the **Stagecoach West 10 bus** to Almondsbury Depot you will see a cricket ground on you right take the entrance to the cricket ground and walk over to the football ground past the tennis courts.

Admission

Adults £5 OAP's/Students, Under 16's £2

Bishop Sutton

Ground - Lakeview Wick Road Bishop Sutton BS39 5XN

Telephone: (01275) 333097

Founded: 1977

Capacity: 1,500 (100 Seated)
Team Nickname: Bishop

Driving to the Ground



Take the M5 junction 15 and join the M4 to Junction 19 and then join the M32 to the end and at Cabots Circus lights take a left and follow it down Temple Gate and at the Bath Bridge Roundabout take a right onto the A37 and at the roundabout and take the third exit onto the A368 to the Butchers Arms pub take a right the ground is at the back of the pub.







ᄎ 2 minutes –



672 →



Train to **Bristol Temple Mead Railway Station** walk up to the bus stops and from Stop T1 and take the **Eurotaxis 672 Bus** to Bishop Sutton at the Butchers Arms on Wick Road the bus stops within two minutes of the ground and walk back turn right and walk up the lane to the ground

Admission

Adults £6 OAP's/Students Under 16's £3

Bishop's Lydeard

Ground - Darby Way Bishops Lydeard TA4 3BA

Telephone: 07956 682637

Founded: 1912

Capacity: 1,500 (120 Seated)
Team Nickname: Bishops

Driving to the Ground



Exit M5 at Junction 25, form the north take the fifth exit and from the south take the second exit and take A358 towards Minehead, go straight on at the next roundabout, once past Marine Camp, go straight over the roundabout and take the right turn into Bishops Lydeard, at the T junction turn right, head through the village (past Co-op), continue on the road for 1.5 miles, the club is on the right-hand side after the last row of houses.



Public Transport & Walking











6 minutes

Train to **Taunton Railway Station** then from outside **Somerset Busses 28 Bus** and take it to Hithermead and then take the first right and take the road up for 700 yards and the sign for the ground in on the right then take the path to the ground.



Admission

Adults £5 OAP's/Students Under 16's £3

Brislington

Ground - Brislington Stadium Ironmould Lane Brislington Bristol BS4 5RS

Telephone: (0117) 9774030

Founded: 1956

Capacity: 3,000 (150 seated)
Team Nickname: foxes

Driving to the Ground



Take M4 to Junction 19 and then join the M32 to Junction 1 and the roundabout take the first exit on the A4174 and go straight on at 9 roundabouts following the A4174 at the tenth take the third exit onto the A4 and its first right into Ironmould lane the ground is at the top















Train to Temple Mead Railway Station, then First Bus in Bristol, Bath and West 349 Bus to Broom Hill, Whitmore Avenue then after a few yards turn left into Broomhill Road then third left into Ironmould Lane and follow it all the way down to the ground.



Tigers Roar

Admission

Adults £6 OAP's/Students Under 16's £3

Bristol Telephones

Ground - TRA Ground, Stockwood Lane, Bristol. BS14 8SJ

Telephone: 01275 891776

Founded: 1948

Capacity: 1,500 (100 seated)
Team Nickname: Phones



Driving to the Ground



From the North take the A37 Wells Road, at Whitchurch, turn left at traffic lights at Toby Carvery, continue on this road, crossing two mini roundabouts, after the second the ground can be found on the right by BS14 Club.



From the south take the Keysham Bypass At 'Rest a While' cafe bear left to Stockwood Hill. Continue on past Stockwood Vale GC and across two mini-roundabouts, the ground can be found on the left just past the entrance to BS14 Club.

Public Transport











6 minutes

Train to **Bristol Temple Meads Railway Station** then walk over to Stop IF at Temple Gate and take the **First in Bristol Citylines 2 bus** and get off at Pynne Road in Stockwood on Ladman Road at the Baptist church walk back turn right and walk down to the ground which on your left after 400 yards.

Admission

Adults £5 OAP's/Students £3 Under 16's £2

Cheddar

Ground - Bowdens Park, Draycott Road, Cheddar BS27 3RL

Telephone -01934 707271

Founded: 1892

Capacity: 1,500 (100 Seated)
Team Nickname: Cheesemen

Driving to the Ground



From M5 Junction 22 take the slip road to the roundabout and take the third exit onto the Bristol Road follow signs for A38- Bristol Airport at eh roundabout take the second exit to keep on the A38, turn right at the New Inn onto A371 signposted Axbridge/Cheddar, then follow through village and club is located on the right of the A371 heading towards Wells with small car park.

Public Transport







126 →

入 6 minutes

Train to **West Milton Railway Station** then walk to the end of the Station Approach and take a right and walk down to the roundabout and there take a right into Maltlands and cross the road and take the **First Bus in Bristol**, **Bath and West 126 Bus** to Union Street in Cheddar turn left and walk up Church Street over the Bridge and the club is on the right.



Admission

Adults £6 OAP's/Students £4 Under 12's £1

FC Bristol

Ground: Oaklands Park, Gloucester Road, Almondsbury BS32 4AG

Telephone: 01454 615888

Founded: 2008 (Lebeq United FC)
Capacity: 1,000 (80 Seated)
Team Nickname: United





Take junction 15 on the M5 from the south take the first exit and from the north take the third exit on to the Gloucester Road, turn left at lights and ground is 150m on left hand side up the lane.

Public Transport













Train to **Bristol Parkway Railway Station** there walk out of the main entrance and then take a left and walk down 3 minutes to Stop B and take the **Stagecoach West 10 bus** to Almondsbury Depot walk back and turn right the ground is on the right.

Admission

Adults £5 OAP's/Students £3

Gillingham Town

Ground: Woodwater Lane, off Hardings Lane, Gillingham. SP8 4WL

Telephone: 07545 650808

Founded: 1879 (Phoenix Hotel FC) **Capacity:** 1,000 (100 Seated)

Team Nickname: Gills



Hardings Lane



From the north take the M5 to Junction 15 and join the M4 and take the M4 to Junction 18 and take the third exit at the roundabout and join the A46 at eh Larkhall junction take the slip road and at the roundabout take the first exit onto the A4, at the mini roundabout take a right follow the road past the George Inn then fourth left into Down Lane.

At the roundabout take the second exit and join the A36 and at the next take the third exit onto the A361 then straight on at the next roundabout then second exit at the next roundabout, at eh next roundabout take the first exit onto the B3092 and continue for 10 mile and at Charles Farris take a right for Gillingham and then straight on at the first roundabout and second at the next roundabout and first at the next then first right into Hardings Lane the old ground will be on the right continue up the track the new ground is on the left.

From the south take the A303 and then take the turn of for the B3081 and at the end do a left and first left onto the B3081 and at the T Junction take a right for Shaftsbury and Gillingham and at eh lights take a right for the railway station and take the first exit at the roundabout then first right into Hardings Lane the old ground will be on the right continue up the track the new ground is on the left.

Public Transport





14 minutes

Take the train to **Gillingham Railway Station** and walk to the end of the station path and take a right and first left at the roundabout then the first right into Hardings Lane the old ground will be on the right continue up the track the new ground is on the left.

Admission

Adults £6
OAP's/Students Under 16's £4

Hallen

Ground - Hallen Centre Moorhouse Lane Hallen BS10 7RU

Telephone: (0117) 9505559

Founded: 1949 (Lawrence Weston FC)

Capacity: 2,000 (200 Seated)
Team Nickname: Armadillos



From the M5 take Junction 18 from the North and south join the M49 and the first roundabout go straight on into Crowley Road and take the third exit at the next roundabout onto the A403 and straight on at eh next roundabout into Smoke Lane at take a right at Alder Kings when the road goes right into Severn Road and at crossroads turn right into Moorhouse Lane with the ground is on the right after 400m and has a small car park.



Public Transport











26 minutes

Train to **Avonmouth Railway Station** take the path to Gloucester Road and follow it left and then right into McLaren Road and take the **First Bus Citylines 3 bus** to Hallen Road (you can get the same bus from Bristol Parkway) and then turn left or right if you come from Parkway and walk up at crossroads turn left into Moorhouse Lane with the ground is on the right after 400m

Admission

Adults £6
OAP's/Students Under 16's £4

Hengrove Athletic

Ground - Norton Lane Whitchurch BS14 0BT


Telephone: 01275 832894

Founded: 1948

Capacity: 1,500 (130 seated)
Team Nickname: The Grove



From the north take A37 from Bristol through Whitchurch village past Maes Knoll pub, over hump bridge taking the next right into Norton Lane with the ground is on left immediately after Garden Centre.



From the south take A37 going towards Bristol, when you reach Whitchurch village follow signs for Whitehall Garden Centre into Norton Lane with the ground is on left immediately after Garden Centre.

Public Transport









376 →



6 minutes

Train to **Bristol Temple Mead Railway Station** and walk down to Temple Gate turn right and at stop TF take the **First Bus in Bristol**, **Bath and West 376 Bus** and alight at Sleep Hill on the Bristol Road in Whitchurch then walk a few yards and take a left down Norton Lane go past the Cricket Club and the ground is on the left after the gardening centre.

Admission

Adults £5 OAP's/Students £3 Under 12's £1

Longwell Green Sports

Ground - Longwell Green Community Centre Shellards Road Longwell Green BS30 9DW

Telephone: (0117) 9323722

Founded: 1966

Capacity: 1,000 (80 Seated)
Team Nickname: Green

Driving to the Ground



Take the M4 to Junction 18 and then Leave at Junction 1 on the M32 to follow signs for Ring road (A4174) and at the roundabout take the first exit and at eh go straight on at the next seven roundabout, at the eighth roundabout which is the Kingsfield roundabout take the first exit into Marsham Way, straight on at the next roundabout, at the first set of traffic lights turn left into Woodward Drive, continue to mini roundabout and take the second exit into Parkwall Road and continue to Shellards Road with the entrance to the ground on the left with the ground is situated to the rear of the Community Centre.



Public Transport











10 minutes

Train to **Bristol Parkway Railway Station** then from the bus stop get the **First Bus in Bristol, Bath and West 19 Bus** to Cadbury Heath Newton Road walk straight down Parkhill Road and the road becomes Shellard Road walk down till you see the sign for the Community Centre on the left turn up the lane and the ground is in front of you.



Admission

Adults £5 OAP's/Students £3 Under 16's £2

Nailsea & Tickenham

Ground - Fryth Way, Pound Lane Nailsea BS48 2AS

Telephone: 07870 818 165

Founded: 2015 (Merger of Nailsea Town and Tickenham Town FC)

Capacity: 1,000 (50 Seated)
Team Nickname: Purple Army



Driving to the Ground



Take the M5 to Junction 19 and from the south take the third exit and from the north take the first exit and at the light take a right for Portbury and follow the road left into Mill Lane and at the T Junction take a right onto Clevedon Road just before the fire station take a right into Pound Lane and the crossroads take a right into Frythe Way when the road goes left go straight on down the lane to the ground.

Public Transport & Walking





Train to **Nailsea & Blackwell Railway Station** and from outside the main entrance turn left and walk up Station Road and at Horwood Road take a left and at the roundabout take a left and then first right and at the mini roundabout take a left into Silver Street and just before Noggins chip shop take a right into Fosse Lane and walk straight up and the ground is on the left after going through the trees the ground is at the end of the lane.

Admission

Adults £5 OAP's/Students £3 Under 12's £1

Odd Down

Ground - Lew Hill Memorial Ground Combe Hay Lane Odd Down Bath BA2 8PA

Telephone: (01225) 832491

Founded: 1901

Capacity: 1,000 (160 Seated)
Team Nickname: Down



Driving to the Ground



Take the M32 to Junction 3 and at the roundabout take the first exit onto the A4 and at the next roundabout take the second exit onto the A4320, then straight on at the next cross the river and at the Bridge roundabout take the third exit and merge onto the Bath Road.

Go straight on at the next roundabout and join the Keynsham by Pass and go straight on at the globe Pub roundabout onto Pennyquick and at the roundabout take the second exit onto

the Old Fosse Road and at eh T Junction take a right and then first exit at the roundabout and the ground is in front of you with a small car park and a very nice Social club for refreshments

Public Transport/Walking







2 minutes -



171 or 172 →



10

minutes

Train to Bath Railway Station and then take the First Bus in Bristol, Bath and West 171 or 172 Bus to Combe Hay then take the first left and walk down the lane till the end then do a quick right left up the lane follow it and the entrance to the ground is on the left.

Admission

Adults £7
OAP's/Students Under 16's £3

Oldland Abbotonians

Ground - Aitchison Playing Field, Castle Road, Oldland Common BS30 9PP

Telephone - 01179 328263

Founded: 1910 (Oldland St Anne's) merged with Longwell Green Abbotonians 1993)

Capacity: 1,000 (120 Seated)

Team Nickname: O's





Exit the M4 at Junction 19 to M32, then exit M32 at Junction 1 after 400 yds and take first exit from roundabout for A4174. Straight on at the next five roundabouts, at next roundabout take first exit to Deanery Road (A420) and continue to the Griffin Public house and turn right into Bath Road, continue to Oldland Common on the High Street and look for Dolphin Public House then turn for Castle Road is next left between Chinese Chip Shop and Post Office and follow the road left and the ground is at the end of Castle Road.

Public Transport









42 →



6 minutes

Train to Lawrence Hill Railway Station and then on the station approach take the First Bus in Bristol, Citylines 42 Bus to The Dolphin pub on Oldland Common High Street take a left turning for Castle Street which is next between Chinese Chip Shop and the Post Office with the ground at the end of Castle Road on the right.

Admission

Adults £5 OAP's/Students £3 Under 16's £2

Portishead Town

Ground - Bristol Road, Portishead, Bristol BS20 6QG

Telephone - 01275 817600

Founded: 1912 (Portishead St Peters FC)

Capacity: 1,200 (110 Seated)
Team Nickname: Posset

Driving to the Ground



Leave M5 at Junction 19 and from the south take the first exit and from the north take the fourth exit onto the Portbury Hundred, take the road to Portishead, at the roundabout first exit onto Portishead Common signposted Clevedon and Police H.Q, the ground is 150 yards along the road on left before the bus stop.

Public Transport





. 12 minutes →



X2 →



2 minutes

Train to **Bristol Temple Mead Railway Station** walk out on to Temple gate turn left walk straight on at Temple Gate Roundabout into Victoria Street it goes to the left after crossing the bridge over the Avon and becomes Baldwin Street then when it bends right walk straight on

into St Augustine's Parade and from Stop C7 take the **First Bus in Bristol**, **Bath and West X2 Bus** which drops you outside the ground on Middle Bridge.



Admission

Adults £5 OAP's/Students Under 16's £2

Radstock Town

Ground - Southfields Recreation Ground Southfields Radstock BA3 3NZ

Telephone: (01761) 435004 Founded: 1895 (Radstock FC) Capacity: 1,250 (100 Seated) Team Nickname: Miners





From the North exit the M4 at Junction 19 to M32, then exit M32 at Junction 1 after 400 yds and take first exit from roundabout for A4174. Straight on at the next eight roundabouts, at next roundabout take first exit to Marsham Way and straight on at the next roundabout then first exit the next roundabout onto the A431.

Then follow the directions for Keynsham after take the first left after the Lock Keeper pub into Avon Mill Lane, then straight on second exit, first exit, straight on and second exits at the next five roundabouts into Wellsway and then at Keynsham Motors lights straight on with a slight right onto the A39 and just before you enter Farmborough take a left into Timsbury Road, at the T Junction take a left onto the B3115 and at the Camerton mini roundabout take left onto Camerton Road and at the T Junction take a right onto the A367.

At the double roundabout in the town centre take the first exit for the A362 towards Frome, then take the third turning on the right (on a sharp right-hand bend) the ground is 200 metres straight ahead but if you see the Fromeway Pub you have gone too far!



From the south take the A367 to Sommerville roundabout then take the second exit into the St and at the next roundabout take the second exit then take the third turning on the right (on a sharp right-hand bend) the ground is 200 metres straight ahead but if you see the Fromeway Pub you have gone too far!

Public Transport









10 minutes

Train to **Bath Spa Railway Station** and then take the **First Bus in Bristol, Bath and West X2 Bus** from Stance 7 of the Bus Station to Victoria Hall (NW-Bound) (on The Street) then walk to the end take a right and walk past the cooperative store and take the second right and walk down down Frome Road and walk up the hill half way up take a right into Carlingford Lane Road and walk up the hill when the road bends at a white garage take the second left the lane leads you to the ground.

Admission

Adults £5 OAP's/Students £2 Under 16's Free

Tytherington Rocks

Ground - Hardwicke Playing Field Woodlands Road Tytherington GL12 8UJ

Telephone: 07837 555776 **Nickname**: The Rocks

Founded: 1932

Capacity: 1,500 (50 Seats)

Driving to the Ground



Take the M4 to junction 20 and then M5 to junction 16 and take the third exit at the roundabout onto Gloucester Road (A38) then continue on the A38 then turn right for Tytherington at traffic lights sign posted a Tytherington Quarry, take road down under the M5 motorway bridge at bottom of hill turn left and follow Woodlands Road to The Hardwicke Field.



Public Transport & Walking





 \rightarrow 8 mins





→ 5 mins

Train to **Yate Railway Station** then walk over to the Shopping Centre Stop B walk a few yards to Stop E and take the **Stagecoach West 622 bus** to Stow Hill Road in Tytherington walk down and take the first left and walk up Woodlands Road and the ground is behind the trees on the right.

Admission

Adults £6 Concessions and Children £3

Programme

£1.00

Warminster Town

Ground - Weymouth Street Warminster, BA129NS

Telephone – 01985 217825

Founded: 1878

Capacity: 1,200 (100 Seated)

Team Nickname: Town

Driving to the Ground



Take A36 and turn into A350 at traffic lights with the club is situated approximately 400 yards on the left-hand side at top of Weymouth Street.



Public Transport





Train to **Warminster Railway Station** then walk up the Station Approach at the end take a right into High Street and then first left into Weymouth Road and go straight through the roundabout and the ground is on the right.

Admission

Adults £5 OAP's/Students Under 16's £3.50

Wells City

Ground - Athletic Ground Rowdens Road Wells BA5 1TU

Telephone: (01749) 679971

Founded: 1890

Capacity: 1,500 (200 Seated)
Team Nickname: Abbots

Driving to the Ground



From the North and Southwest follow A39 to Strawberry Way to roundabout, then follow (A371) East Somerset Way and take the right turn into Rowdens Road with the ground is on left.

From the East then take the A371 from Shepton Mallet, after approximately 5 miles on East Somerset Way take the left turn into Rowdens Road with the ground is on left.



Public Transport







 \rightarrow

💦 10 minute

Train to Bristol Temple Mead Railway Station and First Bus in Bristol, Bath and West 376 Bus from the bus stop outside the station to Wells Bus Station walk down Princes Road past Tesco and the film centre then left after the Regal Cinema and walk down Priory Road, past the Sheraton Inn on the left till you reach the roundabout then straight on then turn left into Rowdens Road the ground is in front of you.

Admission

Adults £6
OAP's/Students £3
Under 16's free

Wincanton Town

Ground – Wincanton Sports Ground Moor Lane Wincanton BA9 9ES

Telephone – 01963 31815

Founded: 1890

Capacity: 1,500 (170 Seated)
Team Nickname: Wasps

Driving to the Ground



Take the A357 via Sturminster Newton turn right at the roundabout after passing under the A303 into Laurence Hill and follow the road across three further roundabouts into Southgate Road. Traffic from the A303 will also enter Southgate Road when following the signs to the town, then at the junction turn right in the direction of Buckhorn Weston going under the A303 again before entering Moor Lane with Wincanton Sports Centre is on the left.

Public Transport











7 minutes

From the south take the train to **Yeovil Pen Mill Railway Station** walk up the Station Approach Road to Sherborne Road then turn right and at the first bus stop take the **Somerset Busses 58 Bus** to Shadwell Lane then turn right into Moor Lane walk straight down the road under the bridge and the ground is 200 yards on the left walk through the gate and the pitch is on the right.







2 minutes -



664



10 minutes

From the North take the train to **Castle Cary Railway Station** and take the **South West 664 bus** to Market Place in Wincanton walk down to a left and right then go to a mini roundabout and follow the signs for the football club and the ground is 200 yards on the left walk through the gate and the pitch is on the right.

Admission

Adults £5 OAP's/Students Under 16's £4